

### NOTICE OF PUBLIC HEARING CONSENT

Pursuant to Section 53 (Consent) of *The Planning Act* 

FILE NUMBER:C-2020-02APPLICANT:AllanPROPERTY:2 Willow Farm Lane<br/>PLAN 65M-2685, Lot 86RELATED<br/>APPLICATIONS:n/aZONING:ER(73) Estate Residential Exception ZonePURPOSE:A Consent Application has been submitted to sever one (1) lot, and<br/>to establish a 6.0m wide servicing easement.

A Location Map and Site Plan illustrating the request are attached. This Application will be heard by the Committee of Adjustment on the Date and Time shown below.

DATE:	July 9, 2020
TIME:	7:00 p.m.
LOCATION:	Electronic Meeting (Please visit <u>https://www.youtube.com/user/Townofaurora2012</u> for live stream of the meeting)

**<u>NOTE</u>**: As a result of COVID-19, Town Hall and other Town facilities have been CLOSED to the public. During this time, Committee of Adjustment meetings will be held electronically and may be viewed via live stream. Please visit the Town's website for further details.

You may express your views about this Application, for consideration by the Committee, in the following ways:

i) Participate in the electronic meeting as a live delegate. Please send a delegation request to the Secretary–Treasurer, Brashanthe Manoharan, at <u>BManoharan@aurora.ca</u> no later than 4:30pm on July 6, 2020. Once the

request has been received, instructions will be provided on how to make your delegation during the electronic meeting.

The Delegation Request form is located on the Town website: <u>https://www.aurora.ca/en/business-and-development/resources/development-planning/Committee-of-Adjustment/Delegation-Request-Form---Fillable.pdf</u>

ii) Provide written comments. Please email your comments to the Secretary – Treasurer, Brashanthe Manoharan, at <u>BManoharan@aurora.ca</u> no later than 12:00pm (noon) on July 9, 2020. Alternatively, comments may be mailed to Town Hall at the address below. Please note, mailed comments must be received by the Town prior to the meeting in order to be considered by the Committee.

> Town of Aurora 100 John West Way, Box 1000 Aurora, ON L4G 6J1

If you wish to be notified of the Decision with respect to this Application, you must complete the enclosed "Request for Decision" form. The form can also be found at <u>https://www.aurora.ca/en/business-and-development/resources/development-planning/Committee-of-Adjustment/Request-for-Decision---Fillable.pdf</u>. This form is to be emailed to <u>BManoharan@aurora.ca</u> **no later than 4:30pm on July 10, 2020.** 

If you receive this notice as an owner of land containing seven or more residential units, please post this notice in a location that is visible to all property residents.

Should you have any questions regarding this application, please contact Brashanthe Manoharan at <u>BManoharan@aurora.ca</u> or at **905-727-3123 Ext. 4223**.

#### Personal Information Collection Notice

Your personal information and your comments are collected under the legal authority of the *Planning Act*, *R.S.O. 1990*, Chapter c.P.13, as amended. Your comments in respect to this Application will become part of the decision making process of the Application as noted on this form. Pursuant to Section 27 of the *Municipal Freedom of Information and Protection of Privacy Act*, *R.S.O. 1990*, c. M.56, as amended, (the "Act") public feedback to planning proposals is considered to be a public record and may be disclosed to any individual upon request in accordance with *the Act*. Questions about this collection should be directed to the Town Clerk, Town of Aurora, 100 John West Way, Box 1000, Aurora ON L4G 6J1 905-727-3123.

DATED THIS 24<sup>TH</sup> DAY OF JUNE 2020

SM

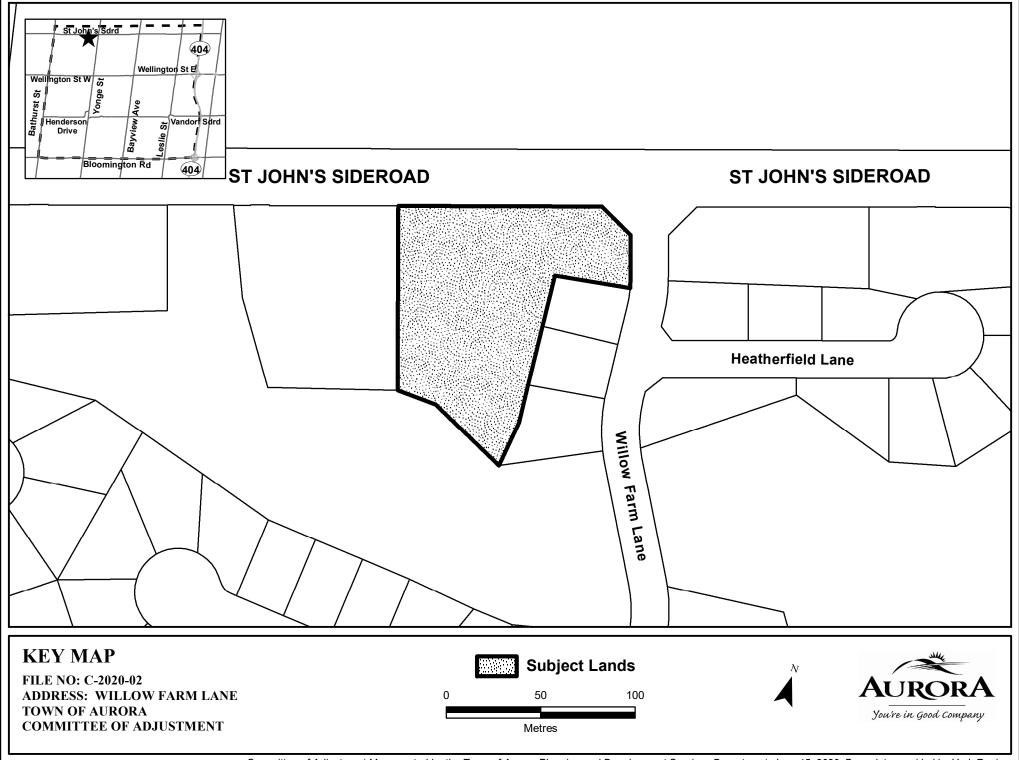
Brashanthe Manoharan Secretary-Treasurer Committee of Adjustment

### ATTACHMENTS

Attachment 1 – Location Map Attachment 2 – Site Plan Attachment 3 – Request for Decision

### Agenda packages will be available prior to the Hearing at:

https://www.aurora.ca/agendas



Committee of Adjustment Map created by the Town of Aurora Planning and Development Services Department, June 15, 2020. Base data provided by York Region.

SEVERANCE SKETCH

## LOT 86 PLAN 65M-2685 BEING IN THE

TOWN OF AURORA

REGIONAL MUNICIPALITY OF YORK SCALE 1 : 400

0 5 10 20 metres

E.R.GARDEN LTD.

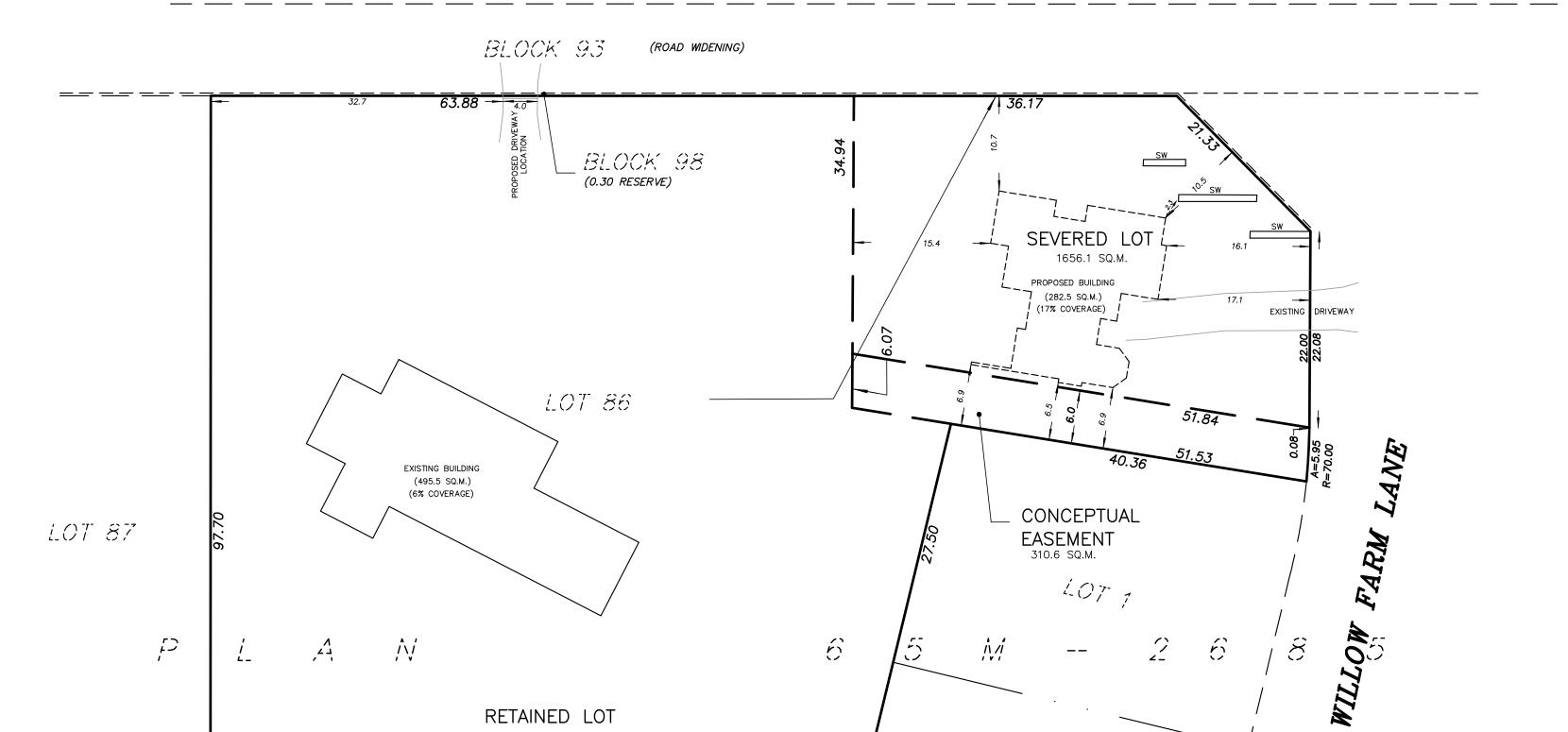
"METRIC" DISTANCES SHOWN ON THIS PLAN ARE IN METRES AND CAN BE CONVERTED TO FEET BY DIVIDING BY 0.3048

LEGEND

PIN DENOTES PROPERTY IDENTIFICATION NUMBER SW DENOTES STONE WALL

# ST. JOHN'S SIDEROAD

(ROAD ALLOWANCE BETWEEN LOTS 85 AND 86, CONCESSION 1, GEOGRAPHIC TOWNSHIP OF KING)



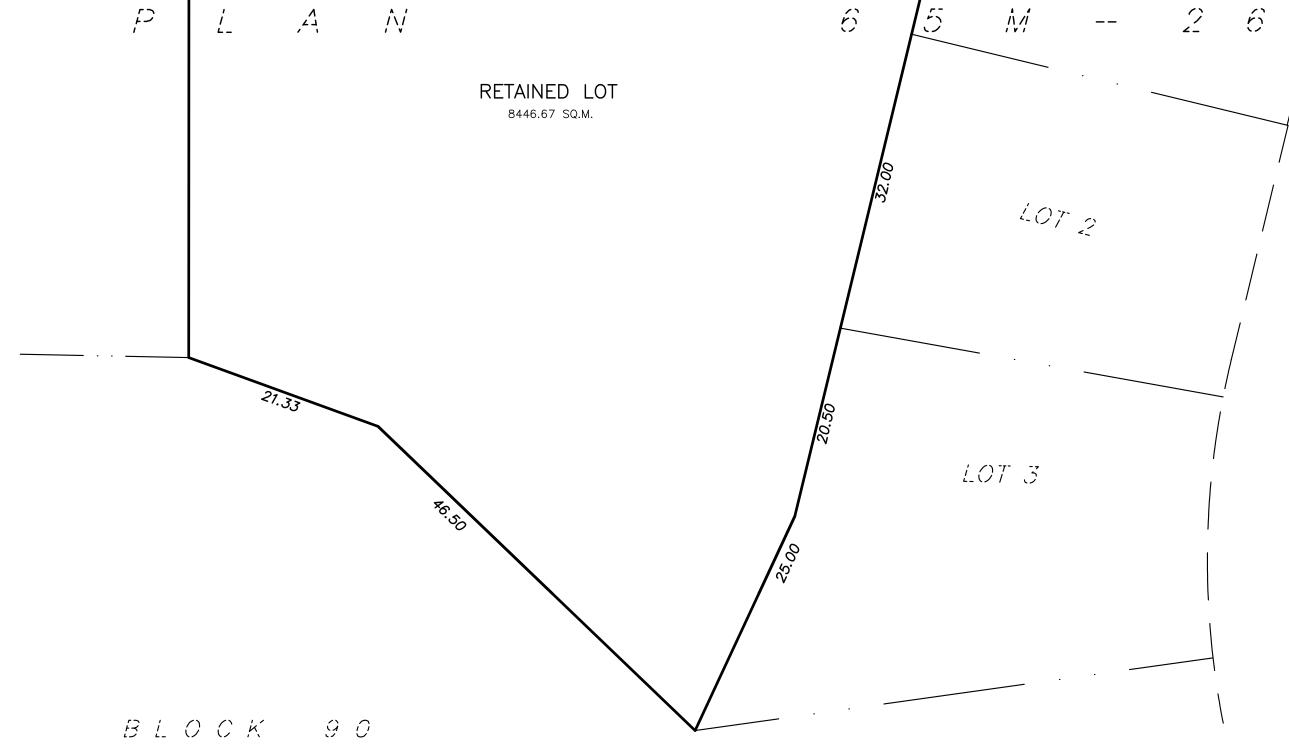
© E.R.G	GARDEN LTD.	ONTARIO LAND	SURVEYOR
E.R.GARDEN	LIMIT	ED	DRAWN BY: R.D.
ONTARIO LAND SI 1260 JOURNEY'S END CIRC			FILE No.
NEWMARKET ONTARIO L3			19-7425

DATE

THE FIELD MEASUREMENTS WERE COMPLETED APR 24 2019

E.R. GARDEN

CAUTION: THIS IS NOT A PLAN OF SURVEY AND SHALL NOT BE USED EXCEPT FOR THE PURPOSE EXPRESSED IN THE TITLE BLOCK BOUNDARY INFORMATION TAKEN FROM OFFICE RECORDS



FILE NO. 19-7425



# TOWN OF AURORA COMMITTEE OF ADJUSTMENT REQUEST FOR DECISION

Agenda Item Number:

Meeting Date: \_\_\_\_\_

Application Name:

File Number(s):

## **IMPORTANT NOTICE**

You <u>must</u> complete this form and submit it to the Secretary-Treasurer to ensure your name and address are accurately noted for future notification.

This meeting is your opportunity to voice any opinions or comments you may have regarding an Application for approval of a Minor Variance/Permission or Consent. Under the *Planning Act*, for a Minor Variance and Permission, Section 45(10) states that the Secretary-Treasurer shall send one copy of the decision, to each person or public body who appeared in person or by counsel at the hearing AND who filed with the Secretary-Treasurer a written request for Notice of the Decision. For Consent, Section 53(17) states that if the Committee gives or refuses to give provisional Consent, the Committee shall ensure written Notice of the Decision is given to each person or public body that made a written request to be notified of decision or conditions.

**<u>NOTE</u>**: Due to COVID-19, all Request for Decisions shall be emailed to Brashanthe Manoharan, Secretary-Treasurer, at <u>bmanoharan@aurora.ca</u>.

Please print clearly and provide information requested below.							
Name: (MR./MRS./MS) (First) (Last)							
(Mi Address:	R./MRS./MS)	(First)		(Last)			
— Municipality:			Postal Code:	(Must Be Provided)			
Telephone:	Residence		E-Mail:				
	Business		E-Mail:				

Notice of Decision and/or future consideration of this Committee of Adjustment Application will be provided by *E-Mail*.

NOTE: Notice of this meeting was given by mail to all owners within 120 metres (400 feet) of the subject lands

Personal information on this form is collected under the legal authority of the *municipal act*, R.S.O.1990, and C.M.45, as amended. This information will be used for the purposes of sending correspondence relating to matters before council. The information is collected and maintained for the purpose of creating a record that is available to the general public pursuant to section 27 of the *municipal freedom of information and protection of privacy act*, R.S.O. 1990, C.M.56, as amended. Questions about this collection should be directed to the town clerk, town of aurora, 100 john west way, box 1000, aurora, Ontario, I4g 6j1, telephone: 905-727-3123 ext. 4771