

# NOTICE OF PUBLIC HEARING MINOR VARIANCE

## Pursuant to Section 45(5) of The Planning Act

FILE NUMBER: MV-2021-34

**APPLICANT:** Dormlind Developments Limited

**PROPERTY:** 22 Kingwood Lane

PLAN 65R-3298 LOT 1

**ZONING:** R4(501) (Detached Fourth Density Residential Exception Zone)

**PURPOSE:** A Minor Variance Application has been submitted to facilitate a two-

storey detached dwelling on the property.

**BY-LAW** 

**REQUIREMENT:** 

1) Section 7.2 of the Zoning By-law requires a minimum rear yard

setback of 7.5 metres.

**PROPOSAL:** 

a) The applicant is proposing a two-storey detached dwelling,

which is 6.5 metres to the rear property line.

A Location Map and Site Plan illustrating the request are attached. This Application will be heard by the Committee of Adjustment on the Date and Time shown below.

DATE: December 9, 2021

TIME: 7:00 p.m.

**LOCATION:** Electronic Meeting

(Please visit

https://www.youtube.com/user/Townofaurora2012

for live stream of the meeting)

**NOTE:** As a result of COVID-19, Town Hall and other Town facilities have been CLOSED to the public. During this time, Committee of Adjustment meetings will be held electronically and may be viewed via live stream. Please visit the Town's website for further details.

You may express your views about this Application, for consideration by the Committee, in the following ways:

- i) Participate in the electronic meeting as a live delegate. Please send a delegation request to the Secretary-Treasurer, Brashanthe Manoharan, at <a href="mailto:BManoharan@aurora.ca">BManoharan@aurora.ca</a> no later than 4:30pm on December 7, 2021. Once the request has been received, instructions will be provided on how to make your delegation during the electronic meeting.
  - The Delegation Request form is located on the Town website: <a href="https://www.aurora.ca/en/business-and-development/resources/development-planning/Committee-of-Adjustment/Delegation-Request-Form---Fillable.pdf">https://www.aurora.ca/en/business-and-development/resources/development-planning/Committee-of-Adjustment/Delegation-Request-Form---Fillable.pdf</a>
- ii) **Provide written comments.** Please email your comments to the Secretary Treasurer, Brashanthe Manoharan, at <a href="mailto:BManoharan@aurora.ca">BManoharan@aurora.ca</a> no later than 12:00pm (noon) on <a href="mailto:December 9">December 9</a>, 2021. Alternatively, comments may be mailed to Town Hall at the address below. Please note, mailed comments must be received by the Town prior to the meeting in order to be considered by the Committee.

Town of Aurora 100 John West Way, Box 1000 Aurora, ON L4G 6J1

If you wish to be notified of the Decision with respect to this Application, you must complete the enclosed "Request for Decision" form. The form can also be found at <a href="https://www.aurora.ca/en/business-and-development/resources/development-planning/Committee-of-Adjustment/Request-for-Decision---Fillable.pdf">https://www.aurora.ca/en/business-and-development/resources/development-planning/Committee-of-Adjustment/Request-for-Decision---Fillable.pdf</a>. This form is to be emailed to BManoharan@aurora.ca no later than 4:30pm on December 10, 2021.

If you receive this notice as an owner of land containing seven or more residential units, please post this notice in a location that is visible to all property residents.

Should you have any questions regarding this application, please contact Brashanthe Manoharan at <a href="mailto:BManoharan@aurora.ca">BManoharan@aurora.ca</a> or at **905-727-3123 Ext. 4223**.

### **Personal Information Collection Notice**

Your personal information and your comments are collected under the legal authority of the *Planning Act, R.S.O. 1990,* Chapter c.P.13, as amended. Your comments in respect to this Application will become part of the decision making process of the Application as noted on this form. Pursuant to Section 27 of the *Municipal Freedom of Information and Protection of Privacy Act, R.S.O. 1990,* c. M.56, as amended, (the "Act") public feedback to planning proposals is considered to be a public record and may be disclosed to any individual upon request in accordance with the Act. Questions about this collection should be directed to the Town Clerk, Town of Aurora, 100 John West Way, Box 1000, Aurora ON L4G 6J1 905-727-3123.

DATED THIS 25th DAY OF NOVEMBER 2021



Brashanthe Manoharan Secretary-Treasurer Committee of Adjustment

#### **ATTACHMENTS**

Attachment 1 - Location Map

Attachment 2 – Site Plan

Attachment 3 – Request for Decision

# Agenda packages will be available prior to the Hearing at:

https://www.aurora.ca/agendas



# **LOCATION MAP**

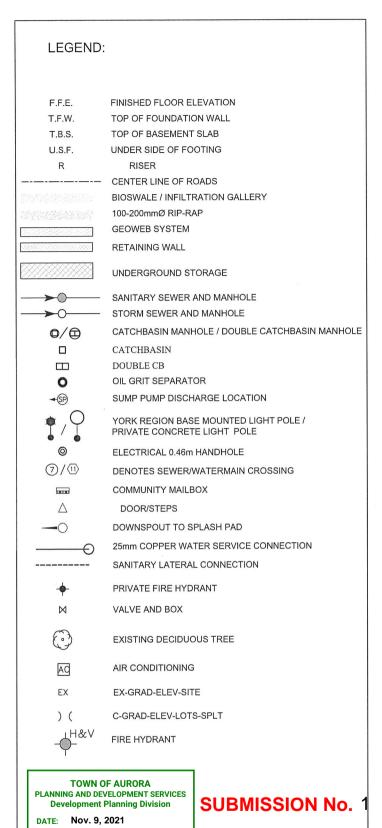
**22 KINGWOOD LANE** FILE: MV-2021-34

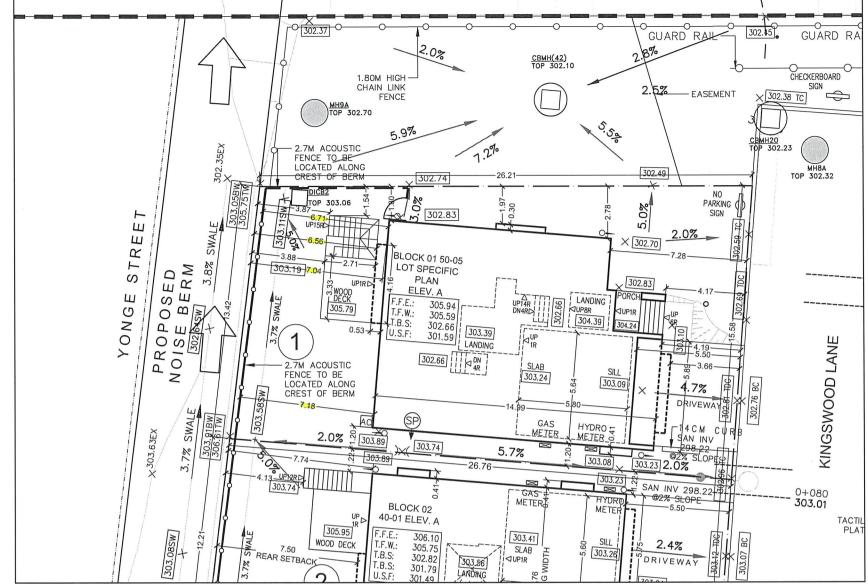


**SUBJECT LANDS** 





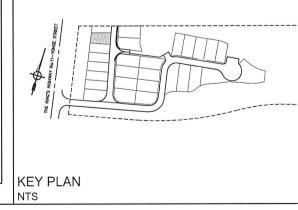




MODEL 50-05 ELEVATION A AREA CALCULATIONS		
GROUND FLOOR PLAN	1678.51 FT <sup>2</sup> [155.94 M <sup>2</sup> ]	
SECOND FLOOR PLAN	1667.10 FT <sup>2</sup> [154.88 M <sup>2</sup> ]	
DEDUCT OPEN AREAS	0.00 FT <sup>2</sup> [0.00 M <sup>2</sup> ]	
ADD FINISHED BASEMENT	444.43 FT <sup>2</sup> [41.29 M <sup>2</sup> ]	
GROSS FLOOR AREA	3790.04 FT <sup>2</sup> [352.11 M <sup>2</sup> ]	
	-	

COVERAGE W/ PORCH	1739.17 FT <sup>2</sup> [161.57 M <sup>2</sup> ]
COVERAGE W/O PORCH	1678.51 FT <sup>2</sup> [155.94 M <sup>2</sup> ]

LOT #2	RMITTED PROPOSED 50% 34.1% 50% 40.5% 50% 39.8%	LOT COVERAGE (Cont'd)  LOT #21  LOT #22  LOT #22  LOT #23	50% 50% 50%	9ROPOSED 31.08% 40.17% 38.0%
LOT #5 LOT #6 LOT #7 LOT #8	50% 39.0% 50% 42.75% 50% 41.85% 50% 34.55% 50% 39.76%	LOT #24 LOT #25 LOT #26 LOT #27	50% 50% 50% 50%	43.76% 43.88% 43.43% 39.6%
LOT #10 LOT #11 LOT #12 LOT #13	50% 42.72% 50% 41.75% 50% 41.44% 50% 39.94% 50% 33.26% 50% 41.47%			
LOT #16 LOT #17 LOT #18 LOT #19	50% 43.89% 50% 43.89% 50% 33.08% 50% 37.9% 50% 34.29%		98.7m²  341m² -14.9%  453.7m²	
LOT <b>#</b> 20	50% 39.73%		1399m² 1949m² –24.4%	PER NET LOT AR



#### NOTES:

- SANITARY LATERAL INVERTS SPECIFIED ARE DESIGN INVERTS.
- AS-BUILT ELEVATIONS MAY BE DIFFERENT. BUILDER TO CONFIRM INVERTS PRIOR TO CASTING OF FOOTINGS.
  - ALL UTILITIES TO BE IN ACCORDANCE WITH DESIGN PLANS FROM THE UTILITY COMPANIES (EG BELL, ALECTRA, ETC.)
    PROPOSED TREES TO BE COORDINATED WITH
- LANDSCAPE PLANS.

-		
	LOT.	<del></del>
	1.	EWED FOR: GRADING AS BEING IN CONFORMANCE WITH THE DRAINAGE CONCEPTS SHOWN ON THE APPROVED LOT GRADING PLANS PREPARED BY SCS CONSULTING GROUP LTD. CONFORMANCE WITH THE TOWN OF AURORA GRADING STANDARDS.
		DATE:
		REVIEWED BY:
	ı	

IT IS THE BUILDER'S COMPLETE RESPONSIBILITY TO ENSURE THAT ALL PLANS SUBMITTED FOR APPROVAL FULLY COMPLY WITH THE ARCHITECTURAL GUIDELINES AND ALL APPLICABLE REGULATIONS AND REQUIREMENTS INCLUDING ZONING PROVISIONS AND ANY PROVISIONS IN THE SUBDIVISION AGREEMENT. THE CONTROL ARCHITECT IS NOT RESPONSIBLE IN ANY WAY FOR EXAMINING OR APPROVING SITE (LOTTING) PLANS OR WORKING DRAWINGS WITH RESPECT TO ANY ZONING OR BUILDING CODE OR PERMIT MATTER OR THAT ANY HOUSE CAN BE PROPERLY BUILT OR LOCATED ON ITS LOT.

THIS IS TO CERTIFY THAT THESE PLANS COMPLY WITH THE APPLICABLE ARCHITECTURAL DESIGN GUIDELINES APPROVED BY THE TOWN OF AURORA.



DESIGN

NO.	DATE	REVISION DESCRIPTION	NOTE
04	2021-09-07	ISSUED FOR PERMIT	CITY
05	2021-10-05	ISSUED FOR PERMIT	CITY
06	2021-10-08	ISSUED FOR REVIEW	CONSULTANTS
07	2021-11-04	ISSUED FOR REVIEW	CONSULTANTS
08	2021-11-08	ISSUED FOR COA	CITY

**RECEIVED** 

THIS DRAWING IS COPYRIGHTED INSTRUMENT OF SERVICE AND IT REMAINS THE PROPERTY OF THE CONSULTANT(S). THIS DRAWING IS COPYRIGHTED INSTRUMENT OF SERVICE AND IT REMAINS THE PROPERTY OF THE CONSULTANT(S) IS NOT ALLOWED THE DRAWING IS NOT COORDINATED AND ISSUED FOR CONSTRUCTION UNLESS IT IS STAMPED AND SIGNED, AND THE DATED REVISION FIELD STATES:

PROJ/REV. NO USG 16-198 SHEET TITLE

SITING PLAN-LOT 1 SCALE: 1:200

**ROYAL HILL** 14029 YONGE ST. Aurora ON L4G OP1



236 Lesmill Road Toronto, ON M3B 2T5 phone: 416.850.0021 info@urbanscapearchitect.com | www.urbanscapearchitect.com



# TOWN OF AURORA COMMITTEE OF ADJUSTMENT REQUEST FOR DECISION

Meeting Date:	Date: Agenda Item Number:		
Application Name	e:		
File Number(s):			
	IMPOR	TANT NOTICE	
	te this form and submit it to the future notification.	he Secretary-Treasurer to ens	ure your name and address are
approval of a Mi Permission, Sectior or public body who a written request f refuses to give pro	nor Variance/Permission or Con 45(10) states that the Secretary appeared in person or by coun for Notice of the Decision. For Con	onsent. Under the <i>Planning</i> r-Treasurer shall send one copsel at the hearing AND who ficonsent, Section 53(17) states the shall ensure written Notice of	ave regarding an Application for Act, for a Minor Variance and y of the decision, to each person led with the Secretary-Treasurer is that if the Committee gives or of the Decision is given to each tions.
	OVID-19, all Request for Decisi er, at <u>bmanoharan@aurora.ca</u> .	ons shall be emailed to Bras	
Name:(MR./MR	rly and provide information red		(Last)
Municipality:		Postal Code: _	(Must Be Provided)
Telephone: Re	sidence	E-Mail:	
В	Business	E-Mail:	

Notice of Decision and/or future consideration of this Committee of Adjustment Application will be provided by *E-Mail*.

NOTE: Notice of this meeting was given by mail to all owners within 120 metres (400 feet) of the subject lands

Personal information on this form is collected under the legal authority of the *municipal act*, R.S.O.1990, and C.M.45, as amended. This information will be used for the purposes of sending correspondence relating to matters before council. The information is collected and maintained for the purpose of creating a record that is available to the general public pursuant to section 27 of the *municipal freedom of information and protection of privacy act*, R.S.O. 1990, C.M.56, as amended. Questions about this collection should be directed to the town clerk, town of aurora, 100 john west way, box 1000, aurora, Ontario, l4g 6j1, telephone: 905-727-3123 ext. 4771