

# NOTICE OF PUBLIC HEARING CONSENT

Pursuant to Section 53 of The Planning Act

- **FILE NUMBER:** C-2023-05
- **APPLICANT:** 2352107 ONTARIO LTD
- **PROPERTY:**1588 St John's Sdrd E, Aurora, ON M3J0L5CON 3 PT LOT 26 RS65R9660PART 0F PART 1

# RELATED

APPLICATIONS: MV-2023-34

- **ZONING:** E-BP(504) Business Park, E-BP(503) Business Park
- **PURPOSE:** A Consent Application has been submitted to facilitate the creation of (1) lot.

THE FOLLOWING VARIANCES ARE REQUIRED:

#### Parts 1 & 2 is the retained lot.

1- Based on the information provided to us, we have identified that the retained lots are in compliance with the Zoning By-law.

#### Part 1A is to be severed from the retained lot.

2- 2- Based on the information provided to us, we have identified that the severed lot is in compliance with the Zoning By-law

Please note the following for Block 2:

a) Notwithstanding any provision to the contrary, the minimum Gross Floor Area of all buildings and structure for all uses outlined in Section 24.503 shall be 92.6% of the lot area or portion of the lot within the E-BP (503) Zone for each individual lot.

- b) The maximum Gross Floor Area of all buildings and structures for all uses outlined in Section 24.503 shall be 250% of the lot area or portion of the lot within the E-BP (503) Zone for each individual lot.
- c) The minimum west side yard for the building is 3.0 meters.

A Location Map and Site Plan illustrating the request are attached. This Application will be heard by the Committee of Adjustment on the Date and Time shown below.

DATE:	November 9, 2023
TIME:	7:00 p.m.
LOCATION:	Electronic Meeting (Please visit <u>https://www.youtube.com/user/Townofaurora2012</u> for live stream of the meeting)

**NOTE:** As a result of COVID-19, Town Hall and other Town facilities have been CLOSED to the public. During this time, Committee of Adjustment meetings will be held electronically and may be viewed via live stream. Please visit the Town's website for further details.

You may express your views about this Application, for consideration by the Committee, in the following ways:

 i) Participate in the electronic meeting as a live delegate. Please send a delegation request to the Secretary-Treasurer, Peter Fan, at <u>PFan@aurora.ca no later than</u> <u>4:30pm on November 7, 2023.</u> Once the request has been received, instructions will be provided on how to make your delegation during the electronic meeting.

The Delegation Request form is located on the Town website: <u>https://webforms.aurora.ca/Delegation-Request</u>

ii) Provide written comments. Please email your comments to the Secretary – Treasurer, Peter Fan, at <u>PFan@aurora.ca no later than 12:00pm (noon) on</u> <u>November 9, 2023 Alternatively, comments may be mailed to Town Hall</u> at the address below. Please note, mailed comments must be received by the Town prior to the meeting in order to be considered by the Committee.

Town of Aurora

### 100 John West Way, Box 1000 Aurora, ON L4G 6J1

If you wish to be notified of the Decision with respect to this Application, you must complete the enclosed "Request for Decision" form. The form can also be found at <u>https://www.aurora.ca/en/business-and-development/resources/development-planning/Committee-of-Adjustment/Request-for-Decision---Fillable.pdf</u>. This form is to be emailed to PFan@aurora.ca **no later than 4:30pm on November 9, 2023**.

# If you receive this notice as an owner of land containing seven or more residential units, please post this notice in a location that is visible to all property residents.

Should you have any questions regarding this application, please contact Peter Fan at PFan@aurora.ca or at **(905) 726-4711** 

#### Personal Information Collection Notice

Your personal information and your comments are collected under the legal authority of the *Planning Act*, *R.S.O. 1990*, Chapter c.P.13, as amended. Your comments in respect to this Application will become part of the decision making process of the Application as noted on this form. Pursuant to Section 27 of the *Municipal Freedom of Information and Protection of Privacy Act*, *R.S.O. 1990*, c. M.56, as amended, (the "Act") public feedback to planning proposals is considered to be a public record and may be disclosed to any individual upon request in accordance with *the Act*. Questions about this collection should be directed to the Town Clerk, Town of Aurora, 100 John West Way, Box 1000, Aurora ON L4G 6J1 905-727-3123.

DATED THIS 26<sup>th</sup> DAY OF October 2023

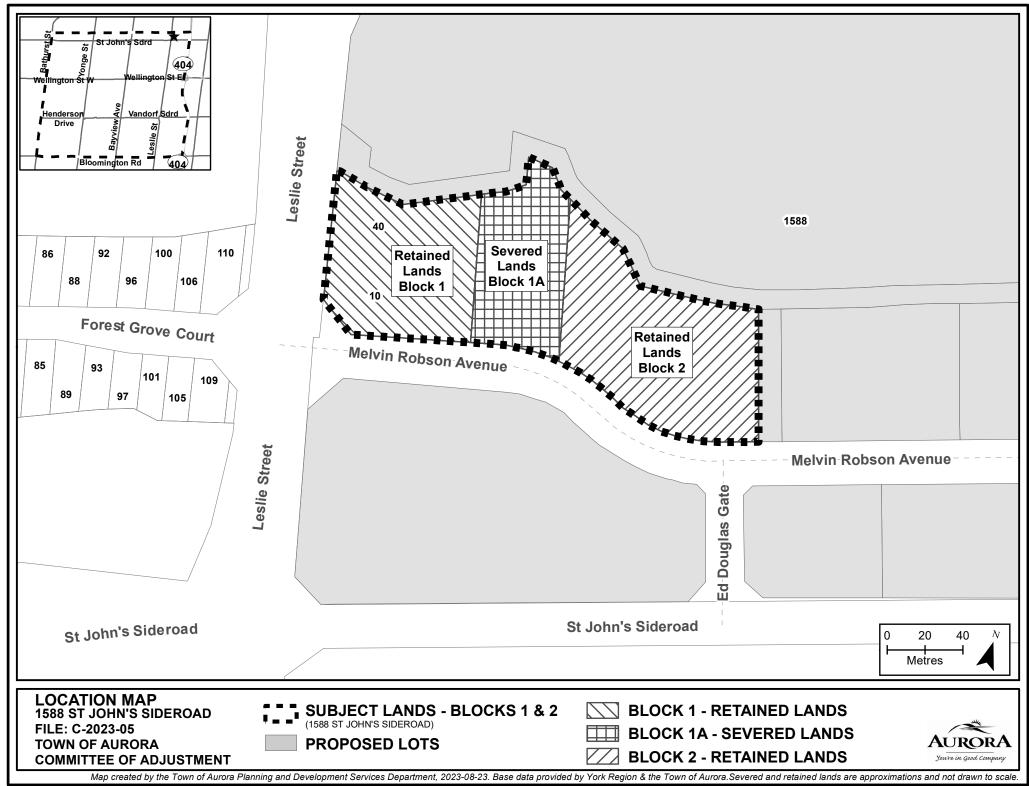
Peter Fan Secretary-Treasurer/Assistant Planner Committee of Adjustment

# ATTACHMENTS

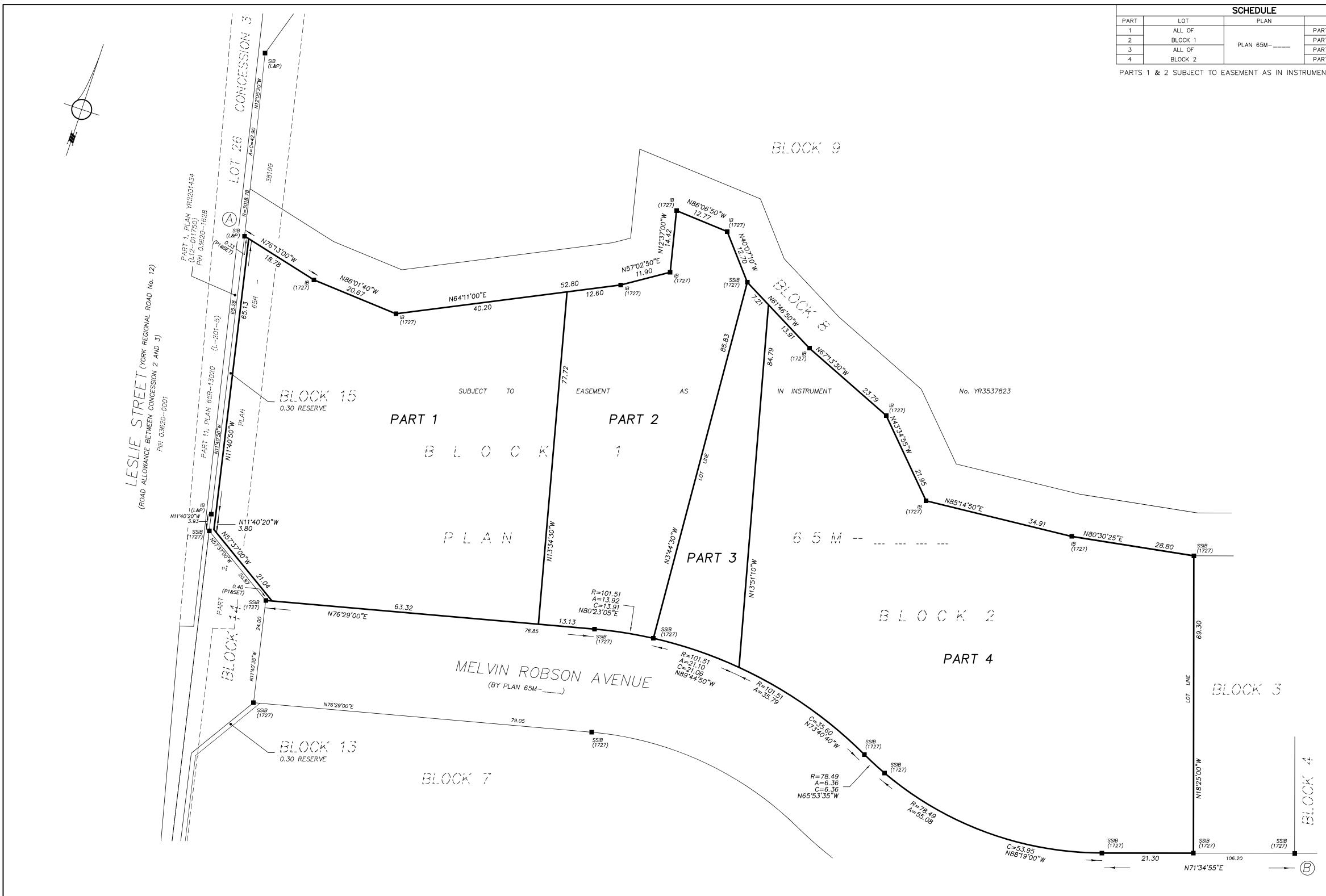
Attachment 1 – Location Map Attachment 2 – Site Plan Attachment 3 – Request for Decision

#### Agenda packages will be available prior to the Hearing at:

https://www.aurora.ca/agendas



Document Path: J:\data\data\Committee of Adjustment Maps\D10 Consents\2023 Consents\C-2023-05\_1588\_St\_Johns\_Sideroad\_2352107\_Ontario\_Inc.mxd



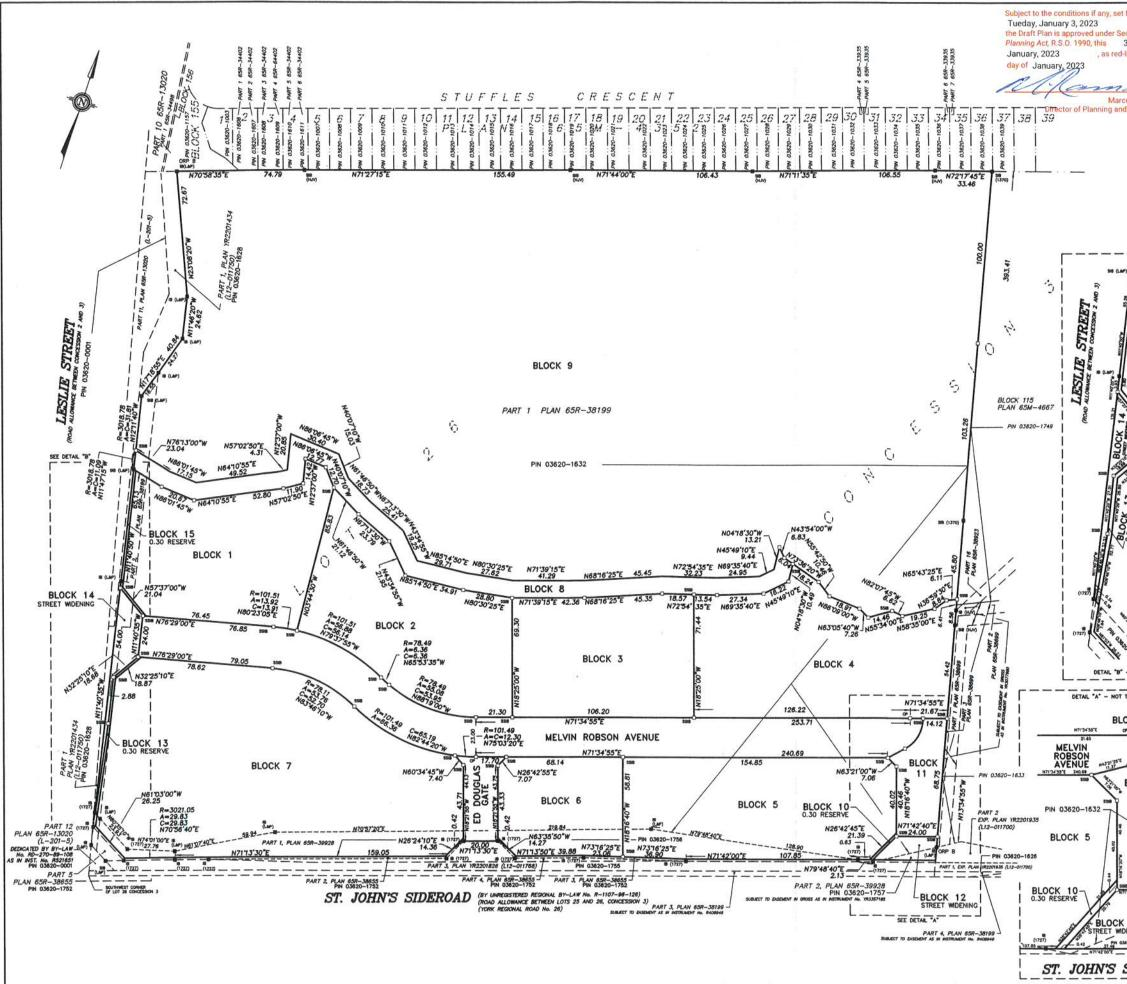
		SCHEDULE	
PART	LOT	PLAN	
1	ALL OF		PART O
2	BLOCK 1		PART O
3	ALL OF	PLAN 05M	PART O
4	BLOCK 2		PART O
	PART 1 2 3 4	1ALL OF2BLOCK 13ALL OF	PART     LOT     PLAN       1     ALL OF       2     BLOCK 1       3     ALL OF

PARTS 1 & 2 SUBJECT TO EASEMENT AS IN INSTRUMENT

PIN - 03620	
- 03620- <u></u>	
- 03620	
F 03620	
(R3537823	
	F SURVEY OF
	(S 1 & 2
	65M_
	65M OF AURORA
	A MUNICIPALITY OF YORK
ILCION/	AL MONICH ALTER OF FORM
SCALE 1	500 METRES
	10 20 40
THE INTEN	DED PLOT SIZE OF THIS PLAN IS 609MM
IN WIDTH A SCALE (	BY 457MM IN HEIGHT WHEN PLOTTED AT OF 1:500
LEGEND	
	NOTES SURVEY MONUMENT FOUND
	NOTES SURVEY MONUMENT SET
	NOTES SHORT STANDARD IRON BAR NOTES STANDARD IRON BAR
	NOTES IRON BAR
	NOTES MEASURED NOTES PLAN 65M
	NOTES PLAN 65M NOTES E.R. GARDEN, O.L.S.
	NOTES LLOYD & PURCELL
ALL BEARIN	IGS AND DISTANCES AGREE WITH CITED
PLANS UNL	ESS OTHERWISE NOTED.
	G NOTES
	ARE UTM GRID, DERIVED FROM OBSERVED REFERENCE AND B, BY REAL TIME NETWORK OBSERVATIONS, UTM
	B1* WEST LONGITUDE), NAD83(CSRS)(2010).
	CE NOTES - METRIC
	AND COORDINATES ARE IN METRES AND CAN BE TO FEET BY DIVIDING BY 0.3048.
	ARE GROUND AND CAN BE CONVERTED TO GRID BY
MULTIPLYIN	G BY THE COMBINED SCALE FACTOR OF 0.999750.
	R'S CERTIFICATE
I CERTIFY TH	
	/EY AND PLAN ARE CORRECT AND IN ACCORDANCE SURVEYS ACT, THE SURVEYORS ACT, THE LAND
	T AND THE REGULATIONS MADE UNDER THEM.
2. THE SURV	EY WAS COMPLETED ON (FIELD NOTE DATE).
/ - · -	
(SIGNATUR	e date)
DATE	E.R. GARDEN, O.L.S.
THIS PLAN (	OF SURVEY RELATES TO AOLS PLAN
SUBMISSION	FORM NUMBER ######
	INTEGRATION DATA
	ERENCE POINTS DERIVED FROM GPS OBSERVATIONS USING A REAL AND ARE REFERRED TO UTM ZONE 17 (81' WEST LONGITUDE)
NAD83(CSRS)(2	
URBAN ACCUR POINT	ACY PER SEC. 14(2), O.REG. 216/10.
A	4876559.15 626362.01
B CAUTION: COORDINATES	4876526.49 626717.92 CANNOT, IN THEMSELVES, BE USED TO RE-ESTABLISH CORNERS OR BOUNDARIES SHOWN ON THIS PLAN
	STATES, IN INCLUDED TO INE COLD TO INE COMPLETE OWNERS ON DUDINIES SHOWN ON THIS PLAN
	-+∕ <b>⊼</b> +∕IBW
	SURVEYORS

IBWSURVEYORS.COM | 1.800.667.0696

PARTY CHIEF: \* DRAWN BY: RADCHECKED BY: ERGPLOT DATE: JUN 20 2023 FILE NAME: A-042371-RPLAN-V2 copies available at LandSurveyRecords.com



forth in our letter dated	PLAN 65	M-	
ection 51 of the	1 2411 00		
3 day of	I CERTIFY THAT THIS P		
lined on this 3	AT: O'CLOCK ON		
	AND ENTERED IN THE F	REGISTER FOR PIN	<ul> <li>AND REQUIRED</li> </ul>
	CONSENTS ARE REGIST	ERED AS PLAN DOCUME	NT No
co Ramunno, MCIP, RPP		BEODECED	NTATIVE FOR LAND REGISTRAR
d Development Services			
	THIS PLAN COMPRISES ALL OF		
	SUBJECT TO EASEMENT IN GR INSTRUMENT YR3357185 (AFFE	DSS OVER PART 2, PLAN 65 CTS PART OF BLOCK 12)	R-39928 AS IN
	22772		
		OF SURVEY OF	
		OF LOT 2	26
		ICESSION 3	5
	GEOGRAPHIC 1	OWNSHIP OF WH	ITCHURCH
	TOWN		RA
		MUNICIPALITY OF	
		SCALE 1 : 1000	. on an
		10 20 30 40 50	metras
BLOCK 8		E.R.GARDEN LTD.	
an and	"METRIC" DISTANCE	S SHOWN ON THIS PLAN ARE CONVERTED TO FEET BY DML	IN METRES AND
	GAN BE	IN TELL OF UNIL	and an analytic
1 1	LEGEND		1
BLOCK 15	DENOTES SURVEY MONUMER		
	DENOTES SURVEY MONUMER	BAR	
0.30 RESERVE	IB DENOTES SHORT STANDARD	IRON BAR	
E i	(1370) DENOTES KRCMAR SURVEY (1727) DENOTES E.R. GARDEN, O.L	.S.	
BLOCK 1	(HJV) DENOTES HOLDING JONES (LAP) DENOTES LLOYD & PURCEL	ANDERVEEN	
12	(OU) DENOTES ORIGIN UNKNOWN PIN DENOTES PROPERTY IDENTI		
123			E NOTED
13 1 0 40	ALL PLANTED MONUMENTS ARE I	TON BARS UNLESS OTHERMS	E NULLU
MELVIN	OBSERVED REFERENCE POINTS (C		
ROBSON	COORDINATES ARE TO AN URBAN		
AVENUE I	POINT ID ORP A	NORTHING 4876730.984	EASTING 626331.608
178 28'00'T	ORP 8	4876500.358	626875.792
state	CAUTION: COORDINATES CANNOT,	IN THEMSELVES, BE USED TO	
		s or bondraits shown on this ri	ARL .
<u>м</u> ш		a de pourboers secter de les ri	AR.
13	BEARING REFERENCE BEARINGS ARE UTM GRID, DERIVE	D FROM OBSERVED REFEREN	CE POINTS & AND B, BY
CK 13 RESERVE	BEARING REFERENCE	D FROM OBSERVED REFEREN RVATIONS, UTM ZONE 17, NA	CE POINTS & AND B, BY DB3 (CSRS) (2010.0).
<b>アレビー</b> 一般 日 日 日 日 日 日 日 日 日 日 日 日 日	BEARING REFERENCE BEARINGS ARE UTM GRID, DERIVE REAL TIME NETWORK (RTN) OBSE	D FROM OBSERVED REFEREN RVATIONS, UTM ZONE 17, NA ROUND AND CAN BE CONVER	CE POINTS & AND B, BY 1083 (CSRS) (2010.0). RTED TO GRID BY
ר קר קר קר קר קר קר קר קר קר קר קר קר קר	BEARING REFERENCE BEARINGS ARE UTM GRID, DERIVE REAL TIME NETWORK (RTN) OBSE DISTANCES ON THIS PLAN ARE O	D FROM OBSERVED REFEREN RVATIONS, UTM ZONE 17, NA ROUND AND CAN BE CONVER	CE POINTS & AND B, BY 1083 (CSRS) (2010.0). RTED TO GRID BY
이 아이 03620-1632   이 아이 03620-1632	BEARING REFERENCE BEARINGS ARE UTM GRID, DERIVE REAL TIME NETWORK (RTN) OBSE DISTANCES ON THIS PLAN ARE O	D FROM OBSERVED REFEREN RVATIONS, UTM ZONE 17, NA ROUND AND CAN BE CONVER	CE POINTS & AND B, BY 1083 (CSRS) (2010.0). RTED TO GRID BY
[1] 22 28 28 29 29 29 29 20 20 20 20 20 20 20 20 20 20 20 20 20	BEARING REFERENCE BEARINGS ARE UTM GRID, DERIVE REAL THE NETWORK (RTN) GBSE DISTANCES ON THIS PLAN ARE O MULTIPLYING BY THE COMBINED S	D FROM OBSERVED REFEREN RVATIONS, UTM ZONE 17, NA ROUND AND CAN BE CONVER	CE POINTS & AND B, BY 1083 (CSRS) (2010.0). RTED TO GRID BY
     	BEARING REFERENCE BEARINGS ARE UTM GRID, DERIVE REAL TIME NETWORK (RTN) OBSE DISTANCES ON THIS PLAN ARE O	D FROM OBSERVED REFEREN RVATIONS, UTM ZONE 17, NA ROUND AND CAN BE CONVER SCALE FACTOR OF 0.999750.	CE POINTS A AND B. BY LOB3 (CSRS) (2010.0). NTED TO GRID BY
BLOCK 7	BEARING REFERENCE BEARINGS ARE UTM GRID, DERIVE REAL TIME NETWORK (RTN) GESE DISTANCES ON THIS PLAN ARE O MULTIPLYING BY THE COMBINED S	D FROM OBSERVED REFEREN RVATIONS, UTM ZONE 17, NA ROUND AND CAN BE CONVER SCALE FACTOR OF 0.899750.	CE POINTS A AND B, BY LOB3 (CSR5) (2010.0). NTED TO GRID BY G ACT RSO 1990
BLOCK 7	BEARING REFERENCE BEARINGS ARE UTM GRID, DERIVE REAL TIME NETWORK (RTN) OBSE DISTANCES ON THIS PLAN ARE O MULTIPLYING BY THE COMBINED S PLANNING APPROVAL APPROVED UNDER SECTIO	D FROM OBSERVED REFEREN RVATIONS, UTM ZONE 17, NA ROUND AND CAN BE CONVER SCALE FACTOR OF 0.899750.	CE POINTS A AND B, BY LOB3 (CSR5) (2010.0). NTED TO GRID BY G ACT RSO 1990
BLOCK 7	BEARING REFERENCE BEARINGS ARE UTM GRID, DERIVE REAL TIME NETWORK (RTN) OBSE DISTANCES ON THIS PLAN ARE O MULTIPLYING BY THE COMBINED S PLANNING APPROVAL APPROVED UNDER SECTIO	D FROM OBSERVED REFEREN RVATIONS, UTM ZONE 17, NA ROUND AND CAN BE CONVER SCALE FACTOR OF 0.899750.	CE POINTS A AND B, BY LIBB3 (CSRS) (2010.0). NTED TO GRID BY G ACT RSO 1990
BLOCK 7	BEARING REFERENCE BEARINGS ARE UTM GRID, DERIVE REAL TIME NETWORK (RTN) OBSE DISTANCES ON THIS PLAN ARE O MULTIPLYING BY THE COMBINED S PLANNING APPROVAL APPROVED UNDER SECTIO	D FROM OBSERVED REFEREN RVATIONS, UTM ZONE 17, NA ROUND AND CAN BE CONVER SCALE FACTOR OF 0.999750. N 51 OF THE PLANNING DAY OF	CE POINTS A AND B, BY LIBB3 (CSRS) (2010.0). NTED TO GRID BY G ACT RSO 1990
BLOCK 7	BEARING REFERENCE BEARINGS ARE UTM GRID, DERIVE REAL THE NETWORK (RTH) GBSE DISTANCES ON THIS PLAN ARE O MULTIPLYING BY THE COMBINED T PLANNING APPROVAL APPROVED UNDER SECTIO AS AMENDED THIS	D FROM OBSERVED REFEREN RVATIONS, UTM ZONE 17, NA ROUND AND CAN BE CONVER SCALE FACTOR OF 0.999750. N 51 OF THE PLANNING DAY OF	CE POINTS A AND B, BY LIBB3 (CSRS) (2010.0). NTED TO GRID BY G ACT RSO 1990
BLOCK 7	BEARING REFERENCE BEARINGS ARE UTM GRID, DERIVE REAL THE NETWORK (RTN) GBSE DISTANCES ON THIS PLAN ARE O MULTIPL'ING BY THE COMBINED I PLANNING APPROVAL APPROVED UNDER SECTIO AS AMENDED THIS	D FROM OBSERVED REFEREN RVATIONS, UTM ZONE 17, MA ROUND AND CAN BE CONVER SCALE FACTOR OF 0.899750. N 51 OF THE PLANNING DAY OF	CE POINTS A AND B. BY UBB3 (CSRS) (2010.0). RTED TO GRID BY G ACT RSO 1990
BLOCK 7	BEARING REFERENCE BEARINGS ARE UTM GRID, DERIVE REAL THE INCTIVIDER (RTM) GESE DISTANCES ON THIS PLAN ARE O MULTIPL'ING BY THE COMBINED IN PLANNING APPROVAL APPROVED UNDER SECTIO AS AMEINDED THIS	D FROM OBSERVED REFEREN RVATIONS, UTH ZONE 17, MA ROURD AND CAN BE CONVER SCALE FACTOR OF 0.999750. N 51 OF THE PLANNING . DAY OF	CE POINTS A AND B, BY UBB3 (CSRS) (2010.0). RTED TO ORID BY G ACT RSO 1990 20 BLOCKS 12 AND 14, THE REETS NAMELY MELVIN
BLOCK 7	BEARING REFERENCE BEARINGS ARE UTM GRID, DERIVE REAL THE INCTIVIDER (RTM) GESE DISTANCES ON THIS PLAN ARE O MULTIPL'ING BY THE COMBINED IN PLANNING APPROVAL APPROVED UNDER SECTIO AS AMEINDED THIS	D FROM OBSERVED REFEREN RVATIONS, UTH ZONE 17, MA ROURD AND CAN BE CONVER SCALE FACTOR OF 0.999750. N 51 OF THE PLANNING . DAY OF	CE POINTS A AND B, BY URB3 (CSR5) (2010.0). RTED TO GRID BY 3 ACT RSO 1990 20 BLOCKS 12 AND 14, THE
BLOCK 7	BEARING REFERENCE BEARINGS ARE UTM GRID, DERIVE REAL THE INCTIVIDER (RTM) GESE DISTANCES ON THIS PLAN ARE O MULTIPL'ING BY THE COMBINED IN PLANNING APPROVAL APPROVED UNDER SECTIO AS AMEINDED THIS	D FROM OBSERVED REFEREN RVATIONS, UTH ZONE 17, MA ROUND AND CAN BE CONVER SCALE FACTOR OF 0.999750. N 51 OF THE PLANNING . DAY OF	CE POINTS A AND B, BY URB3 (CSR5) (2010.0). RTED TO GRID BY G ACT RSO 1990 20 BLOCKS 12 AND 14, THE REETS NAMELY MELVIN ID OUT IN ACCORDANCE WITH
BLOCK 7 BLOCK 7	BEARING REFERENCE BEARINGS ARE UTM GRID, DERIVE REAL THE NETWORK (RTN) GESE DISTANCES ON THIS PLAN ARE O MULTIPL'ING BY THE COMBINED IN PLANNING APPROVAL APPROVED UNDER SECTIO AS AMENDED THIS	D FROM OBSERVED REFEREN RVATIONS, UTM ZONE 17, MA ROUND AND CAN BE CONVER SCALE FACTOR OF 0.999750. N 51 OF THE PLANNING DAY OF	CE POINTS A AND B, BY LIBB3 (CSRS) (2010.0). RTED TO ORID BY G ACT RSO 1990 20 BLOCKS 12 AND 14, THE REETS NAMELY MELVIN D OUT IN ACCORDANCE WITH TION OF THE TOWN OF AURORA
BLOCK 7	BEARING REFERENCE BEARINGS ARE UTM GRID, DERIVE REAL THE INETWORK (RTM) GESE DISTANCES ON THIS PLAN ARE O MULTIPLING BY THE COMBINED IN PLANNING APPROVAL APPROVED UNDER SECTIO AS AMENDED THIS	D FROM OBSERVED REFEREN RVATIONS, UTM ZONE 17, MA ROUND AND CAN BE CONVER SCALE FACTOR OF 0.999750. N 51 OF THE PLANNING DAY OF	CE POINTS & AND B, BY URB3 (CSR5) (2010.0). NTED TO GRID BY G ACT RSO 1990 20 BLOCKS 12 AND 14, THE REETS NAMELY MELVIN ID OUT IN ACCORDANCE WITH TION OF THE TOWN OF AURORA AF BEEN DEDICATED TO
BLOCK 7 BLOCK 7	BEARING REFERENCE BEARINGS ARE UTM GRID, DERIVE REAL THE INETWORK (RTM) GESE DISTANCES ON THIS PLAN ARE O MULTIPLING BY THE COMBINED IN PLANNING APPROVAL APPROVED UNDER SECTIO AS AMENDED THIS	D FROM OBSERVED REFEREN RVATIONS, UTH ZONE 17, MA ROUND AND CAN BE CONVET SCALE FACTOR OF 0.999750. N 51 OF THE PLANNING DAY OF	CE POINTS & AND B, BY URB3 (CSR5) (2010.0). NTED TO GRID BY G ACT RSO 1990 20 BLOCKS 12 AND 14, THE REETS NAMELY MELVIN ID OUT IN ACCORDANCE WITH TION OF THE TOWN OF AURORA AF BEEN DEDICATED TO
BLOCK 7 BLOCK 7	BEARING REFERENCE BEARINGS ARE UTM GRID, DERIVE REAL THE NETWORK (RTM) GESE DISTANCES ON THIS PLAN ARE O MULTIPL'ING BY THE COMBINED IN PLANNING APPROVAL APPROVED UNDER SECTIO AS AMENDED THIS	D FROM OBSERVED REFEREN RVATIONS, UTM ZONE 17, MA ROUND AND CAN BE CONVER SCALE FACTOR OF 0.999750. N 51 OF THE PLANNING DAY OF	CE POINTS & AND B, BY URB3 (CSR5) (2010.0). NTED TO GRID BY G ACT RSO 1990 20 BLOCKS 12 AND 14, THE REETS NAMELY MELVIN ID OUT IN ACCORDANCE WITH TION OF THE TOWN OF AURORA AF BEEN DEDICATED TO
BLOCK 7 BLOCK 7	BEARING REFERENCE BEARINGS ARE UTM GRID, DERIVE REAL THE NETWORK (RTM) GESE DISTANCES ON THIS PLAN ARE O MULTIPL'ING BY THE COMBINED IN PLANNING APPROVAL APPROVED UNDER SECTIO AS AMENDED THIS	D FROM OBSERVED REFEREN RVATIONS, UTH ZONE 17, MA ROUND AND CAN BE CONVET SCALE FACTOR OF 0.999750. N 51 OF THE PLANNING DAY OF	CE POINTS A AND B, BY UBB3 (CSRS) (2010.0). NTED TO GRID BY G ACT RSO 1990 20 BLOCKS 12 AND 14, THE REETS NAMELY MELVIN ID OUT IN ACCORDANCE WITH TION OF THE TOWN OF AURORA AE BEEN DEDICATED TO NY.
BLOCK 7 BLOCK 7	BEARING REFERENCE BEARINGS ARE UTM GRID, DERIVE REAL THE NETWORK (RTM) GESE DISTANCES ON THIS PLAN ARE O MULTIPL'ING BY THE COMBINED IN PLANNING APPROVAL APPROVED UNDER SECTIO AS AMENDED THIS	D FROM OBSERVED REFEREN RVATIONS, UTM ZONE 17, MA ROUND AND CAN BE CONVER SCALE FACTOR OF 0.999750. N 51 OF THE PLANNING DAY OF	CE POINTS & AND B, BY URB3 (CSR5) (2010.0). NTED TO GRID BY G ACT RSO 1990 20 BLOCKS 12 AND 14, THE REETS NAMELY MELVIN ID OUT IN ACCORDANCE WITH TION OF THE TOWN OF AURORA AF BEEN DEDICATED TO
BLOCK 7 BLOCK 7	BEARING REFERENCE BEARINGS ARE UTM GRID, DERIVE REAL THE NETWORK (RTM) GESE DISTANCES ON THIS PLAN ARE O MULTIPL'ING BY THE COMBINED IN PLANNING APPROVAL APPROVED UNDER SECTIO AS AMENDED THIS	D FROM OBSERVED REFEREN RVATIONS, UTM ZONE 17, MA ROUND AND CAN BE CONVER SCALE FACTOR OF 0.999750. N 51 OF THE PLANNING DAY OF	CE POINTS A AND B, BY UBB3 (CSRS) (2010.0). NTED TO GRID BY G ACT RSO 1990 20 BLOCKS 12 AND 14, THE REETS NAMELY MELVIN ID OUT IN ACCORDANCE WITH TION OF THE TOWN OF AURORA AE BEEN DEDICATED TO NY.
BLOCK 7 BLOCK 7 NOT TO SCALE TO SCALE OCK 4 141 BLOCK 11	BEARING REFERENCE BEARINGS ARE UTM GRID, DERIVE REAL THE NETWORK (RTM) GESE DISTANCES ON THIS PLAN ARE O MULTIPL'ING BY THE COMBINED IN PLANNING APPROVAL APPROVED UNDER SECTIO AS AMENDED THIS	D FROM OBSERVED REFEREN RVATIONS, UTM ZONE 17, MA ROUND AND CAN BE CONVER SCALE FACTOR OF 0.999750. N 51 OF THE PLANNING DAY OF	CE POINTS A AND B, BY UBB3 (CSRS) (2010.0). NTED TO GRID BY G ACT RSO 1990 20 BLOCKS 12 AND 14, THE REETS NAMELY MELVIN ID OUT IN ACCORDANCE WITH TION OF THE TOWN OF AURORA AE BEEN DEDICATED TO NY.
BLOCK 7 BLOCK 7 NOT TO SCALE TO SCALE OCK 4 141 BLOCK 11	BEARING REFERENCE BEARING ARE UTM GRID, DERIVE REAL THE INETWORK (ATM) OBSE DISTANCES ON THIS PLAN ARE O MULTIPLINING BY THE COMBINED S PLANNING APPROVAL APPROVED UNDER SECTIO AS AMENDED THIS	D FROM OBSERVED REFEREN RVATIONS, UTH ZONE 17, MA ROUND AND CAN BE CONVEY SCALE FACTOR OF 0.999750. N 51 OF THE PLANNING DAY OF	CE POINTS A AND B, BY UBB3 (CSRS) (2010.0). NTED TO GRID BY G ACT RSO 1990 20 BLOCKS 12 AND 14, THE REETS NAMELY MELVIN ID OUT IN ACCORDANCE WITH TION OF THE TOWN OF AURORA AE BEEN DEDICATED TO NY.
BLOCK 7 HOT TO SCALE TO SCALE OCK 4 10.545 500 BLOCK 11	BEARING REFERENCE BEARING ARE UTM GRID, DERIVE REAL THE INTERVICE (RTM) GBSE DISTANCES ON THIS PLAN ARE O MULTIPLING BY THE COMBINED I PLANNING APPROVAL APPROVED UNDER SECTIO AS AMENDED THIS	D FROM OBSERVED REFEREN RVATIONS, UTH ZONE 17, MA ROUND AND CAN BE CONVET SCALE FACTOR OF 0.999750. N 51 OF THE PLANNING DAY OF	CE POINTS A AND B, BY URB3 (CSR5) (2010.0). NTED TO GRID BY G ACT RSO 1990 20 BLOCKS 12 AND 14, THE HEETS NAMELY MELVIN D OUT IN ACCORDANCE WITH TO NOF THE TOWN OF AURORA AE BEEN DEDICATED TO NY.
BLOCK 7 HOT TO SCALE TO SCALE OCK 4 10.545 500 BLOCK 11	BEARING REFERENCE BEARING ARE UTM GRID, DERIVE REAL THE INTETWORK (RTM) OBSE DISTANCES ON THIS PLAN ARE O MULTIPLYING BY THE COMBINED I PLANNING APPROVAL APPROVED UNDER SECTIO AS AMENDED THIS	D FROM OBSERVED REFEREN RVATIONS, UTH ZONE 17, MA RVATIONS, UTH ZONE 17, MA ROUND AND CAN BE CONVEY SCALE FACTOR OF 0.999750. N 51 OF THE PLANNING DAY OF	CE POINTS A AND B, BY URB3 (CSR5) (2010.0). NTED TO GRID BY G ACT RSO 1990 20 BLOCKS 12 AND 14, THE RECTS NAMELY MELVIN ID OUT IN ACCORDANCE WITH TO INF THE TOWN OF AURORA AE BEEN DEDICATED TO NY.
BLOCK 7 HOT TO SCALE TO SCALE OCK 4 COT SCALE DOCK 11	BEARING REFERENCE BEARINGS ARE UTM GRID, DERIVE REAL THE INTERNORK (RTM) GESE DISTANCES ON THIS PLAN ARE O MULTIPLING BY THE COMBINED IN PLANNING APPROVAL APPROVED UNDER SECTIO AS AMENDED THIS	D FROM OBSERVED REFEREN RVATIONS, UTL ZONE 17, MA ROUND AND CAN BE CONVET SCALE FACTOR OF 0.999750. N 51 OF THE PLANNING DAY OF	CE POINTS A AND B, BY URB3 (CSR5) (2010.0). NTED TO GRID BY G ACT RSO 1990 20 BLOCKS 12 AND 14, THE RECTS NAMELY MELVIN ID OUT IN ACCORDANCE WITH TO INF THE TOWN OF AURORA AE BEEN DEDICATED TO NY.
BLOCK 7 BLOCK 7 NOT TO SCALE TO SCALE OCK 4 TO SCALE DOCK 4 TAU BLOCK 11	BEARING REFERENCE BEARING ARE UTM GRID, DERIVE REAL THE INTETWORK (RTM) OBSE DISTANCES ON THIS PLAN ARE O MULTIPLYING BY THE COMBINED I PLANNING APPROVAL APPROVED UNDER SECTIO AS AMENDED THIS	D FROM OBSERVED REFEREN RVATIONS, UTL ZONE 17, MA ROUND AND CAN BE CONVET SCALE FACTOR OF 0.999750. N 51 OF THE PLANNING DAY OF	CE POINTS A AND B, BY URB3 (CSR5) (2010.0). NTED TO GRID BY G ACT RSO 1990 20 BLOCKS 12 AND 14, THE RECTS NAMELY MELVIN ID OUT IN ACCORDANCE WITH TO INF THE TOWN OF AURORA AE BEEN DEDICATED TO NY.
BLOCK 7 BLOCK 7 NOT TO SCALE TO SCALE OCK 4 10.555 500 14.12 BLOCK 11 BLOCK 11	BEARING REFERENCE BEARINGS ARE UTM GRID, DERIVE REAL THE INTERNORK (RTM) GESE DISTANCES ON THIS PLAN ARE O MULTIPLING BY THE COMBINED I PLANNING APPROVAL APPROVED UNDER SECTIO AS AMENDED THIS	D FROM OBSERVED REFEREN RVATIONS, UTL ZONE 17, MA ROUND AND CAN BE CONVET SCALE FACTOR OF 0.999750. N 51 OF THE PLANNING DAY OF	CE POINTS A AND B, BY URB3 (CSR5) (2010.0). NTED TO GRID BY G ACT RSO 1990 20 BLOCKS 12 AND 14, THE RECTS NAMELY MELVIN ID OUT IN ACCORDANCE WITH TO INF THE TOWN OF AURORA AE BEEN DEDICATED TO NY.
BLOCK 7 BLOCK 7 NOT TO SCALE TO SCALE TO SCALE DOCK 4 TAU BLOCK 11	BEARING REFERENCE BEARINGS ARE UTM GRID, DERIVE REAL THE INTERNORK (RTM) GESE DISTANCES ON THIS PLAN ARE O MULTIPLING BY THE COMBINED T PLANNING APPROVAL APPROVED UNDER SECTIO AS AMENDED THIS UNDER SECTIONAL APPROVED UNDER SECTION AS AMENDED THIS IN BLOCKS TO 9 AND TH BLOCKS TO 9 AND TH IN BLOCKS TO 9 AND TH ANTEN THE STREET MODENING, NA THE SURVEY AND PLAN ARD PLAN ANTO THE SURVEY AND PLAN ARD PLAN AND THE SURVEY WAS COMPLETE OCTOBER, 2022 DECEMBER 2022	D FROM OBSERVED REFEREN RVATIONS, UTH ZONE 17, MA ROUND AND CAN BE CONVET SCALE FACTOR OF 0.999750. N 51 OF THE PLANNING DAY OF	CE POINTS A AND B, BY URB3 (CSR5) (2010.0). NTED TO GRID BY G ACT RSO 1990 20 BLOCKS 12 AND 14, THE RECTS NAMELY MELVIN ID OUT IN ACCORDANCE WITH TO INF THE TOWN OF AURORA AE BEEN DEDICATED TO NY.
BLOCK 7 HOT TO SCALE TO SCALE OCK 4 (17,55 504 BLOCK 11 BLOCK 11 BLOCK 11 BLOCK 11 BLOCK 11 BLOCK 11	BEARING REFERENCE BEARINGS ARE UTM GRID, DERIVE REAL THE INTERNORK (RTM) GESE DISTANCES ON THIS PLAN ARE O MULTIPLING BY THE COMBINED T PLANNING APPROVAL APPROVED UNDER SECTIO AS AMENDED THIS UNDER SECTIONAL APPROVED UNDER SECTION AS AMENDED THIS IN BLOCKS TO 9 AND TH BLOCKS TO 9 AND TH IN BLOCKS TO 9 AND TH ANTEN THE STREET MODENING, NA THE SURVEY AND PLAN ARD PLAN ANTO THE SURVEY AND PLAN ARD PLAN AND THE SURVEY WAS COMPLETE OCTOBER, 2022 DECEMBER 2022	D FROM OBSERVED REFEREN RVATIONS, UTH ZONE 17, MA RVATIONS, UTH ZONE 17, MA RVATIONS, UTH ZONE 17, MA SCALE FACTOR OF 0.999750. N 51 OF THE PLANNING DAY OF	CE POINTS A AND B, BY URB3 (CSR5) (2010.0). NTED TO GRID BY G ACT RSO 1990 20 BLOCKS 12 AND 14, THE RECTS NAMELY MELVIN ID OUT IN ACCORDANCE WITH TO INF THE TOWN OF AURORA AE BEEN DEDICATED TO NY.
BLOCK 7 - NOT TO SCALE TO SCALE OCK 4 - NOT TO SCALE DOCK 11 BLOCK 11 - NOT TO SCALE	BEARING REFERENCE BEARINGS ARE UTM GRID, DERIVE REAL THE INTERNORK (RTM) GESE DISTANCES ON THIS PLAN ARE O MULTIPLING BY THE COMBINED IN PLANNING APPROVAL APPROVED UNDER SECTIO AS AMENDED THIS	D FROM OBSERVED REFEREN RVATIONS, UTL ZONE 17, MA ROUND AND CAN BE CONVET SCALE FACTOR OF 0.999750. N 51 OF THE PLANNING DAY OF	CE POINTS A AND B, BY URB3 (CSR5) (2010.0). NTED TO GRID BY G ACT RSO 1990 20 BLOCKS 12 AND 14, THE RECTS NAMELY MELVIN ID OUT IN ACCORDANCE WITH TO INF THE TOWN OF AURORA AE BEEN DEDICATED TO NY.
BLOCK 7 BLOCK 7 NOT TO SCALE TO SCALE OCK 4 COT SCALE OCK 4 COT SCALE OCK 4 COT SCALE COT	BEARING REFERENCE BEARINGS ARE UTM GRID, DERIVE REAL THE INTERING DERIVE REAL THE INTERING (RTM) GESE DISTANCES ON THIS PLAN ARE O MULTIPLING BY THE COMBINED T ADPROVED UNDER SECTIO AS AMENDED THIS	D FROM OBSERVED REFEREN RVATIONS, UTL ZONE 17, MA ROUND AND CAN BE CONVET SCALE FACTOR OF 0.999750. N 51 OF THE PLANNING DAY OF	CE POINTS A AND B, BY URB3 (CSR5) (2010.0). NTED TO GRID BY G ACT RSO 1990 20 BLOCKS 12 AND 14, THE RECTS NAMELY MELVIN ID OUT IN ACCORDANCE WITH TO INF THE TOWN OF AURORA AE BEEN DEDICATED TO NY.
BLOCK 7 BLOCK 7 NOT TO SCALE TO SCALE OCK 4 000000000000000000000000000000000000	BEARING REFERENCE BEARING ARE UTM GRID, DERIVE REAL THE INTETWORK (ATM) OBSET MILTIPLYING BY THE COMBINED IN MULTIPLYING BY THE COMBINED IN APPROVED UNDER SECTIO AS AMENDED THIS	D FROM OBSERVED REFEREN RVATIONS, UTH ZONE 17, MA RVATIONS, UTH ZONE 17, MA RVATIONS, UTH ZONE 17, MA SCALE FACTOR OF 0.999750. N 51 OF THE PLANNING DAY OF	CE POINTS A AND B, BY URB3 (CSR5) (2010.0). NTED TO GRID BY G ACT RSO 1990 20 BLOCKS 12 AND 14, THE REETS NAMELY MELVIN ID OUT IN ACCORDANCE WITH TO UNT IN ACCORDANCE WITH TO UNT TO END THE TOWN OF AURORA AE BEEN DEDICATED TO NY.
BLOCK 7 BLOCK 7 NOT TO SCALE TO SCALE OCK 4 COT SCALE OCK 4 COT SCALE COT SCALE	BEARING REFERENCE BEARINGS ARE UTM GRID, DERIVE REAL THE INTERING DERIVE REAL THE INTERING (RTM) GESE DISTANCES ON THIS PLAN ARE O MULTIPLING BY THE COMBINED T ADPROVED UNDER SECTIO AS AMENDED THIS	D FROM OBSERVED REFEREN RVATIONS, UTH ZONE 17, MA RVATIONS, UTH ZONE 17, MA ROUND AND CAN BE CONVET SCALE FACTOR OF 0.999750. N 51 OF THE PLANNING DAY OF	CE POINTS A AND B, BY URB3 (CSR5) (2010.0). NTED TO GRID BY G ACT RSO 1990 20 BLOCKS 12 AND 14, THE REETS NAMELY MELVIN ID OUT IN ACCORDANCE WITH TO NOF THE TOWN OF AURORA AE BEEN DEDICATED TO NY. I MAKE THE AUTHORITY TO BHO THE COMPORATION NCE HEM. FIELDWORK BY: B.F.



# TOWN OF AURORA COMMITTEE OF ADJUSTMENT REQUEST FOR DECISION

Agenda Item Number:

Meeting Date:

Application Name:

File Number(s):

# **IMPORTANT NOTICE**

You <u>must</u> complete this form and submit it to the Secretary-Treasurer to ensure your name and address are accurately noted for future notification.

This meeting is your opportunity to voice any opinions or comments you may have regarding an Application for approval of a Minor Variance/Permission or Consent. Under the *Planning Act*, for a Minor Variance and Permission, Section 45(10) states that the Secretary-Treasurer shall send one copy of the decision, to each person or public body who appeared in person or by counsel at the hearing AND who filed with the Secretary-Treasurer a written request for Notice of the Decision. For Consent, Section 53(17) states that if the Committee gives or refuses to give provisional Consent, the Committee shall ensure written Notice of the Decision is given to each person or public body that made a written request to be notified of decision or conditions.

<u>NOTE:</u> Due to COVID-19, all Request for Decisions shall be emailed to Peter Fan, Secretary-Treasurer, at pfan@aurora.ca.

Please print clearly and provide information requested below.						
Name:	- / 0.4 / 0.4 - )					
(MR./MRS./MS)		(First)	(Last)			
Address:						
_						
Municipality:		Postal Code:				
				(Must Be Provided)		
Telephone:	Residence		E-Mail:			
	Business		E-Mail:			

Notice of Decision and/or future consideration of this Committee of Adjustment Application will be provided by *E-Mail*.

NOTE: Notice of this meeting was given by mail to all owners within 120 metres (400 feet) of the subject lands

Personal information on this form is collected under the legal authority of the *municipal act*, R.S.O.1990, and C.M.45, as amended. This information will be used for the purposes of sending correspondence relating to matters before council. The information is collected and maintained for the purpose of creating a record that is available to the general public pursuant to section 27 of the *municipal freedom of information and protection of privacy act*, R.S.O. 1990, C.M.56, as amended. Questions about this collection should be directed to the town clerk, town of aurora, 100 john west way, box 1000, aurora, Ontario, I4g 6j1, telephone: 905-727-4771