

NOTICE OF PUBLIC HEARING CONSENT

Pursuant to Section 53 (Consent) of The Planning Act

FILE NUMBER: C-2022-04

- **APPLICANT:** Ormsby Realty Ltd.
- **PROPERTY:** 9 and 11 Jasper Drive Lot 201, Plan 517

RELATED

APPLICATIONS: n/a

ZONING: R6 (Semi-Detached and Duplex Dwelling Residential Zone)

PURPOSE: A Consent Application has been submitted to facilitate a validation of title.

A Location Map and Site Plan illustrating the request are attached. This Application will be heard by the Committee of Adjustment on the Date and Time shown below.

DATE:	June 9, 2022
TIME:	7:00 p.m.
LOCATION:	Electronic Meeting (Please visit <u>https://www.youtube.com/user/Townofaurora2012</u> for live stream of the meeting)

NOTE: As a result of COVID-19, Town Hall and other Town facilities have been CLOSED to the public. During this time, Committee of Adjustment meetings will be held electronically and may be viewed via live stream. Please visit the Town's website for further details.

You may express your views about this Application, for consideration by the Committee, in the following ways:

i) **Participate in the electronic meeting as a live delegate.** Please send a delegation request to the Secretary-Treasurer, Brashanthe Manoharan, at

<u>BManoharan@aurora.ca</u> **no later than 4:30pm on June 7, 2022**. Once the request has been received, instructions will be provided on how to make your delegation during the electronic meeting.

The Delegation Request form is located on the Town website: <u>https://www.aurora.ca/en/business-and-development/resources/development-planning/Committee-of-Adjustment/Delegation-Request-Form---Fillable.pdf</u>

ii) Provide written comments. Please email your comments to the Secretary – Treasurer, Brashanthe Manoharan, at <u>BManoharan@aurora.ca</u> no later than 12:00pm (noon) on June 9. 2022. Alternatively, comments may be mailed to Town Hall at the address below. Please note, mailed comments must be received by the Town prior to the meeting in order to be considered by the Committee.

> Town of Aurora 100 John West Way, Box 1000 Aurora, ON L4G 6J1

If you wish to be notified of the Decision with respect to this Application, you must complete the enclosed "Request for Decision" form. The form can also be found at <u>https://www.aurora.ca/en/business-and-development/resources/development-</u> <u>planning/Committee-of-Adjustment/Request-for-Decision---Fillable.pdf</u>. This form is to be emailed to <u>BManoharan@aurora.ca</u> **no later than 4:30pm on June 10, 2022.**

If you receive this notice as an owner of land containing seven or more residential units, please post this notice in a location that is visible to all property residents.

Should you have any questions regarding this application, please contact Brashanthe Manoharan at <u>BManoharan@aurora.ca</u> or at **905-727-3123.**

Personal Information Collection Notice

Your personal information and your comments are collected under the legal authority of the *Planning Act*, *R.S.O. 1990*, Chapter c.P.13, as amended. Your comments in respect to this Application will become part of the decision making process of the Application as noted on this form. Pursuant to Section 27 of the *Municipal Freedom of Information and Protection of Privacy Act*, *R.S.O. 1990*, c. M.56, as amended, (*the "Act"*) public feedback to planning proposals is considered to be a public record and may be disclosed to any individual upon request in accordance with *the Act*. Questions about this collection should be directed to the Town Clerk, Town of Aurora, 100 John West Way, Box 1000, Aurora ON L4G 6J1 905-727-3123.

DATED THIS 26th DAY OF MAY 2022

ZM

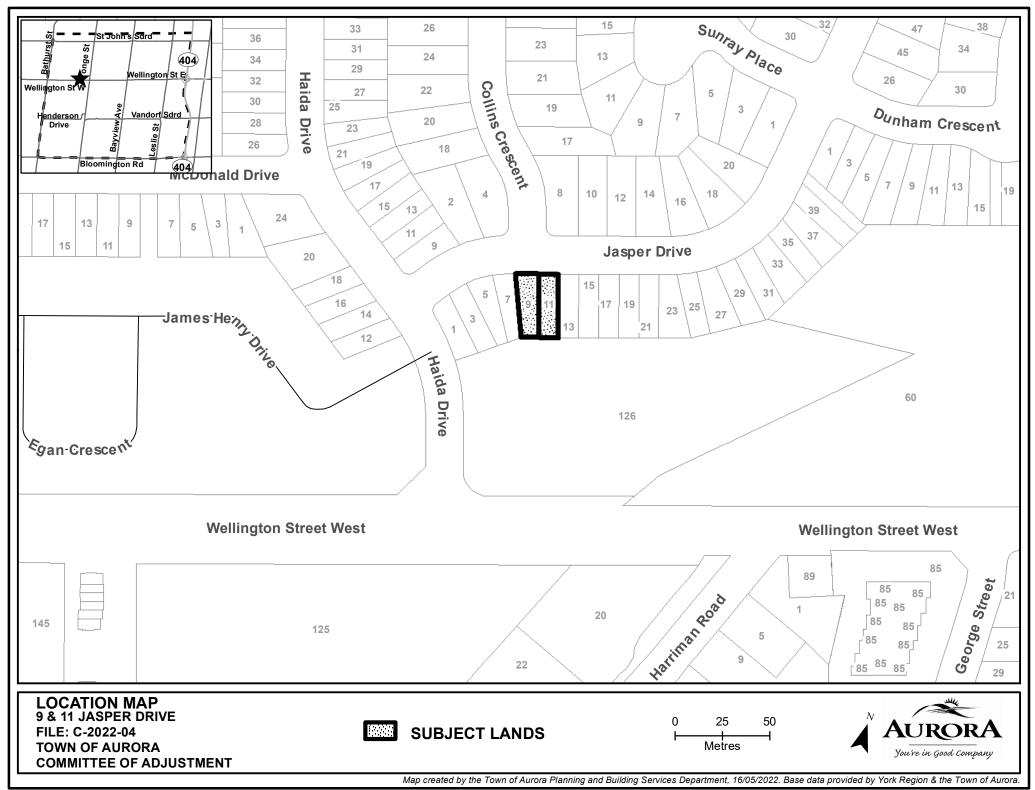
Brashanthe Manoharan Secretary-Treasurer Committee of Adjustment

ATTACHMENTS

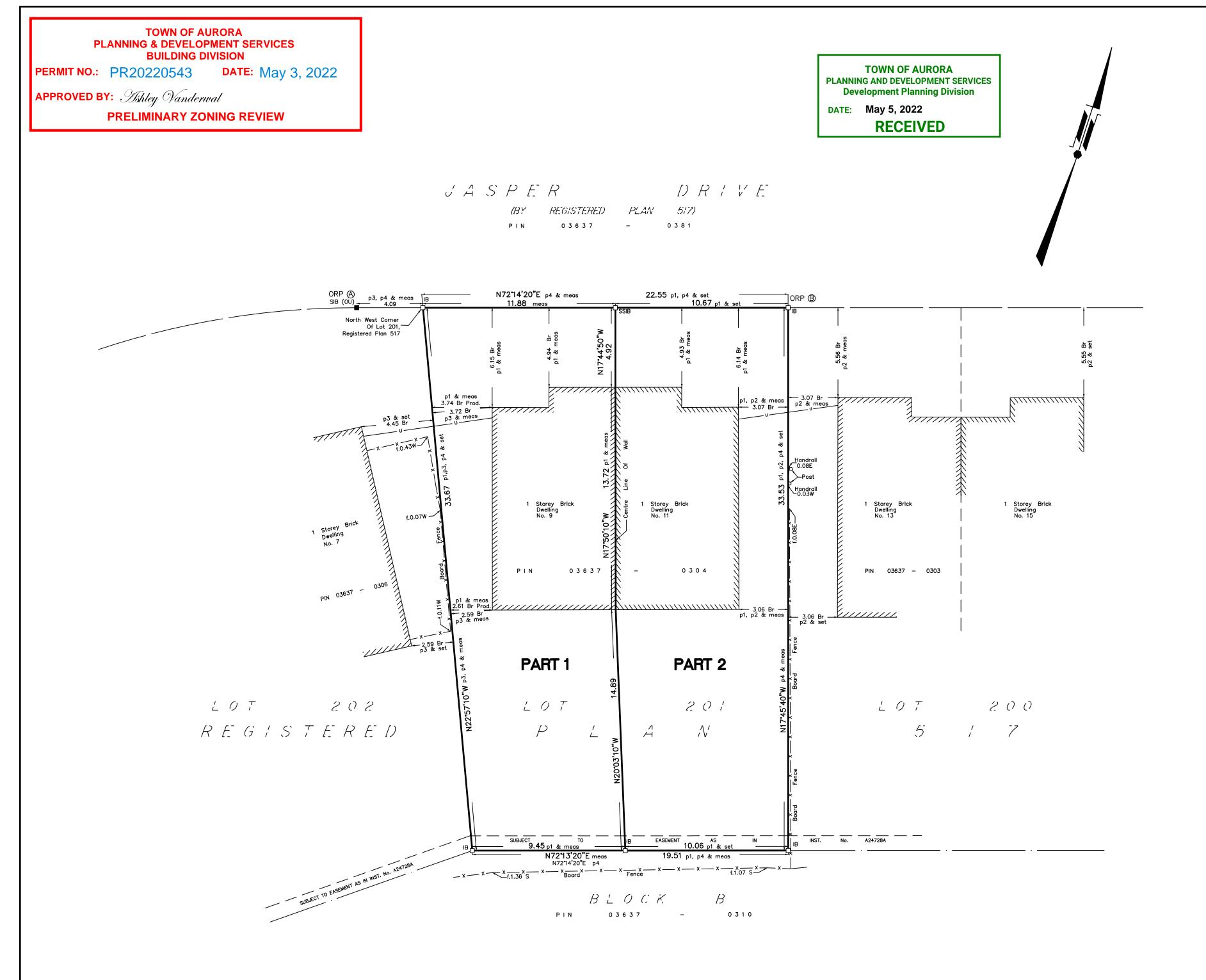
Attachment 1 – Location Map Attachment 2 – Site Plan Attachment 3 – Request for Decision

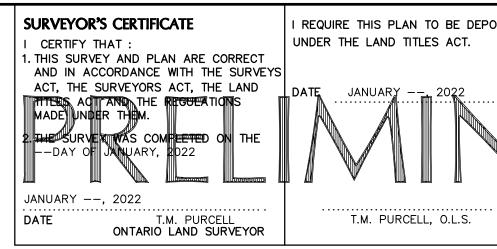
Agenda packages will be available prior to the Hearing at:

https://www.aurora.ca/agendas



Document Path: J:\data\data\Committee of Adjustment Maps\D10 Consents\2022 Consents\C-2022-04-9 and 11 Jasper Dr.mxd






SURVEYOR'S CERTIFICATE I CERTIFY THAT : 1. THIS SURVEY AND PLAN ARE CORRECT	I REQUIRE THIS PLAN TO BE DEP UNDER THE LAND TITLES ACT.	OSITED PLAN 65R RECEIVED AND DEPU	-			
AND IN ACCORDANCE WITH THE SURV ACT, THE SURVEYORS ACT, THE LANE THES ACT AND THE REGULATIONS MADE UNDER THEM. 2. THE SURVEY WAS COMPLETED ON THE DAY OF JANUARY, 2022	DATE JANUARY 2022	DATE				
JANUARY, 2022 DATE T.M. PURCELL ONTARIO LAND SURVEYO	T.M. PURCELL, O.L.S.	REPRESENTATIVE REGISTRAR FOR TI DIVISION OF YORK	HE LAND TITLES			
	SCHEDULE					
PART LOT	REGISTERED PLAN	ALL OF PIN	AREA m²			
<u>1</u> 201	517	03637 – 0304	352.1 352.9			
ART 1 & PART 2 SUBJECT TO EASEME	NT AS IN INST. No. A24728A					
LOT 201 REGISTERED PLAN 517 TOWN OF AURORA REGIONAL MUNICIPALITY OF YORK SCALE 1: 150 2 1 0 5 10 Metres LIOYD & PURCELL A DIVISION OF SCHAEFFER DZALDOV BENNETT LTD. NOTES DISTANCES AND COORDINATES SHOWN ON THIS PLAN ARE IN METRES AND CAN BE CONVERTED TO FEET BY DIVIDING BY 0.3048.						
	CE POINTS (ORP's): UTM ZONE 17, NAI) 83 (CSRS 2010)				
POINT ID	URBAN ACCURACY PER SEC.14 (2) OF NORTHING	O.REG. 216/10. EASTING				
ORP A ORP B	4872897.079 4872905.210	622177.731 622203.113				
COORDINATES CANNOT, IN THEMSELVES,	BE USED TO RE-ESTABLISH CORNERS	OR BOUNDARIES SHOWN ON	THIS PLAN.			
P3 – PLAN OF SURVEY BY L	BAR POINT LOYD PARKER, O.L.S. (JOB No.: 59–47) LOYD PARKER, O.L.S. JOB No.: 59–47 / 59–83) LOYD & PURCELL LTD. FILE No.: AU 517–202) RICK	S APPLIED IU BEARINGS ON	FLAN PJ, P4			
LLO A DIVISION OF	YD & PURCELL SCHAEFFER DZALDOV BENNETT LTD RIO LAND SURVEYORS					

SURVEYOR'S CERTIFICATE	I REQUIRE THIS PLAN TO BE DEF UNDER THE LAND TITLES ACT.	OSITED PLAN 65	-			
AND IN ACCORDANCE WITH THE SU ACT, THE SURVEYORS ACT, THE LAN MADE UNDER THEM. 2. THE SURVEY WAS COMPLETED ON T DAY OF JANUARY, 2022	ND DATE JANUARY 2022					
JANUARY, 2022 DATE T.M. PURCELL ONTARIO LAND SURVEY	T.M. PURCELL, O.L.S.	REPRESENTATIVE REGISTRAR FOR TI DIVISION OF YORK	HE LAND TITLES			
	SCHEDULE					
PART LOT	REGISTERED PLAN	ALL OF PIN	AREA m²			
1 201 2 ART 1 & PART 2 SUBJECT TO EASEM	517	03637 — 0304	352.1 352.9			
PLAN OF SURVEY OF LOT 201 REGISTERED PLAN 517 TOWN OF AURORA REGIONAL MUNICIPALITY OF YORK SCALE 1: 150 2 1 0 5 10 Metres LICYD & PURCELL A DIVISION OF SCHAFFFER DZALDOV BENNETT LTD. NOTES DISTANCES AND COORDINATES SHOWN ON THIS PLAN ARE IN METRES AND CAN BE CONVERTED TO FEET BY DIVIDING BY 0.3048. DISTANCES SHOWN ON THIS PLAN ARE GROUND DISTANCES AND CAN BE CONVERTED TO FEET BY DIVIDING BY THE COMBINED SCALE FACTOR OF 0.999742.						
	NCE POINTS (ORP's): UTM ZONE 17, NA					
POINT ID	NORTHING	EASTING				
ORP A ORP B	4872897.079 4872905.210 S, BE USED TO RE-ESTABLISH CORNERS	622177.731 622203.113				
EGEND SIB – SHORT STANDARD IRC IB – STANDARD IRON BAR B – IRON BAR P – IRON PIPE I – FOUND I – SET Deas – MEASURED RP – OBSERVED REFERENCE I – PLAN OF SURVEY BY – DATED JUNE 17, 1959 2 – PLAN OF SURVEY BY – DATED JULY 9, 1959 3 – PLAN OF SURVEY BY	E POINT LLOYD PARKER, O.L.S. 9 (JOB No.: 59–47) LLOYD PARKER, O.L.S. (JOB No.: 59–47 / 59–83) LLOYD & PURCELL LTD. (FILE No.: AU 517–202) 7 BRICK	S APPLIED TO BEARINGS ON	PLAN P3, P4			
A DIVISION O ONTA	DYD & PURCELL of schaeffer dzaldov bennett lte ARIO LAND SURVEYORS UNIT 28, NEWMARKET, ONTARIO					

SSIB	_	SHORT STANDARD IRON BAR
SIB	_	STANDARD IRON BAR
IB	_	IRON BAR
IP	_	IRON PIPE
	_	FOUND
	-	SET
meas	-	MEASURED
ORP	_	OBSERVED REFERENCE POINT
P1	-	PLAN OF SURVEY BY LLOYD PARKER, O.L.S.
	-	DATED JUNE 17, 1959 (JOB No.: 59-47)
P2	-	PLAN OF SURVEY BY LLOYD PARKER, O.L.S.
	-	DATED JULY 9, 1959 (JOB No.: 59–47 / 59–83)
P3	-	PLAN OF SURVEY BY LLOYD & PURCELL LTD.
	-	DATED MAY 20, 1964 (FILE No.: AU 517–202)
P4	-	REGISTERED PLAN 517
Br	-	SETBACKS TAKEN TO BRICK
f.	-	FENCE
OU	-	ORIGIN UNKNOWN
Prod.	-	PRODUCTION

		LLOYD & PURCELL A DIVISION OF SCHAEFFER DZALDOV BENNETT LTD. ONTARIO LAND SURVEYORS					
		1228 GORHAM S (905) 895-6416	Fax (90		E-MAIL: (855) 779	l_p@c -6500	ontariolandsurv
CAD:	СН		PC:	LM/BL		JOB:	21-483
CALC:	СН		CHK'D:	TMP		FILE:	A2-517-201







TOWN OF AURORA COMMITTEE OF ADJUSTMENT REQUEST FOR DECISION

Agenda Item Number:

Meeting Date: _____

Application Name:

File Number(s):

IMPORTANT NOTICE

You <u>must</u> complete this form and submit it to the Secretary-Treasurer to ensure your name and address are accurately noted for future notification.

This meeting is your opportunity to voice any opinions or comments you may have regarding an Application for approval of a Minor Variance/Permission or Consent. Under the *Planning Act*, for a Minor Variance and Permission, Section 45(10) states that the Secretary-Treasurer shall send one copy of the decision, to each person or public body who appeared in person or by counsel at the hearing AND who filed with the Secretary-Treasurer a written request for Notice of the Decision. For Consent, Section 53(17) states that if the Committee gives or refuses to give provisional Consent, the Committee shall ensure written Notice of the Decision is given to each person or public body that made a written request to be notified of decision or conditions.

<u>NOTE</u>: Due to COVID-19, all Request for Decisions shall be emailed to Brashanthe Manoharan, Secretary-Treasurer, at <u>bmanoharan@aurora.ca</u>.

Please print clearly and provide information requested below.					
Name:					
(Mi Address:	r./Mrs./Ms)	(First)		(Last)	
— Municipality:			Postal Code:	(Must Be Provided)	
Telephone:	Residence		E-Mail:		
	Business		E-Mail:		

Notice of Decision and/or future consideration of this Committee of Adjustment Application will be provided by *E-Mail*.

NOTE: Notice of this meeting was given by mail to all owners within 120 metres (400 feet) of the subject lands

Personal information on this form is collected under the legal authority of the *municipal act*, R.S.O.1990, and C.M.45, as amended. This information will be used for the purposes of sending correspondence relating to matters before council. The information is collected and maintained for the purpose of creating a record that is available to the general public pursuant to section 27 of the *municipal freedom of information and protection of privacy act*, R.S.O. 1990, C.M.56, as amended. Questions about this collection should be directed to the town clerk, town of aurora, 100 john west way, box 1000, aurora, Ontario, I4g 6j1, telephone: 905-727-3123 ext. 4771